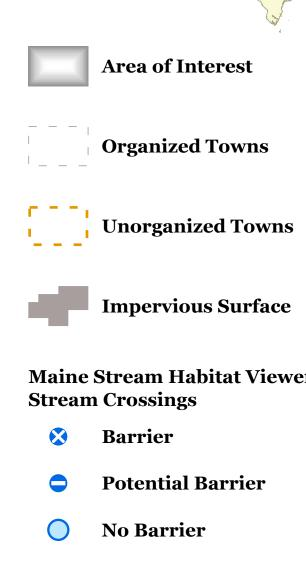


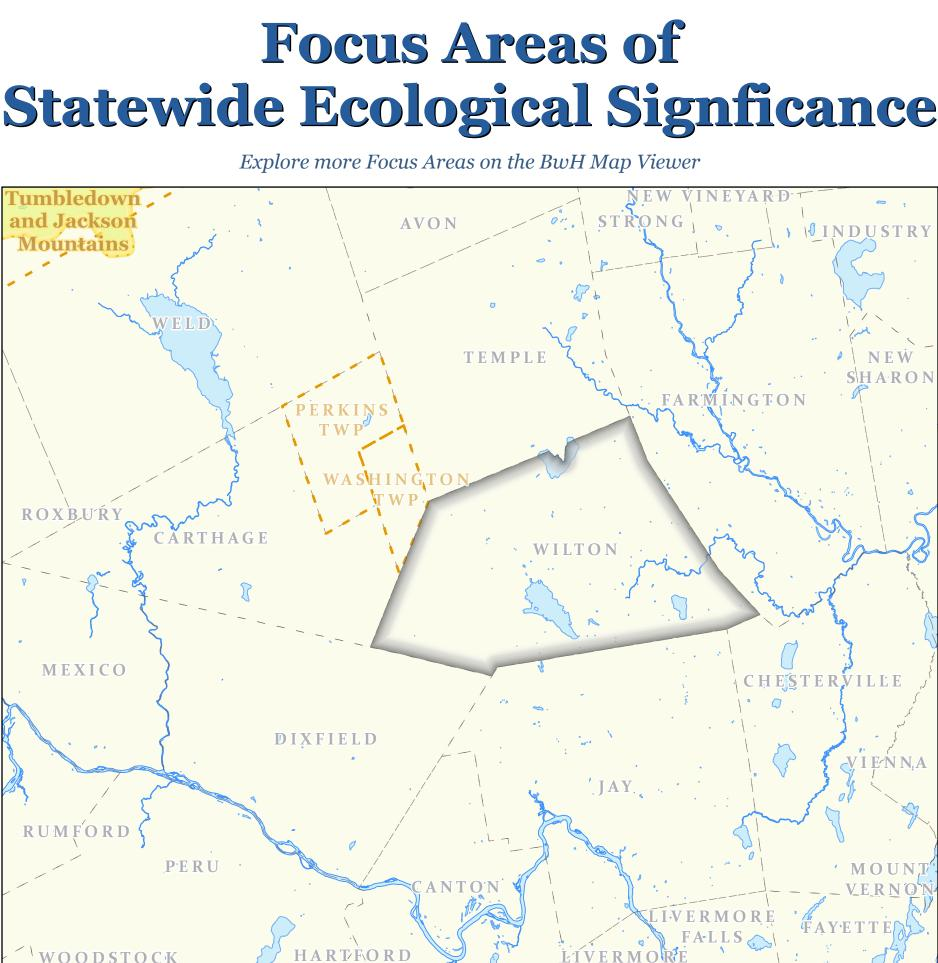


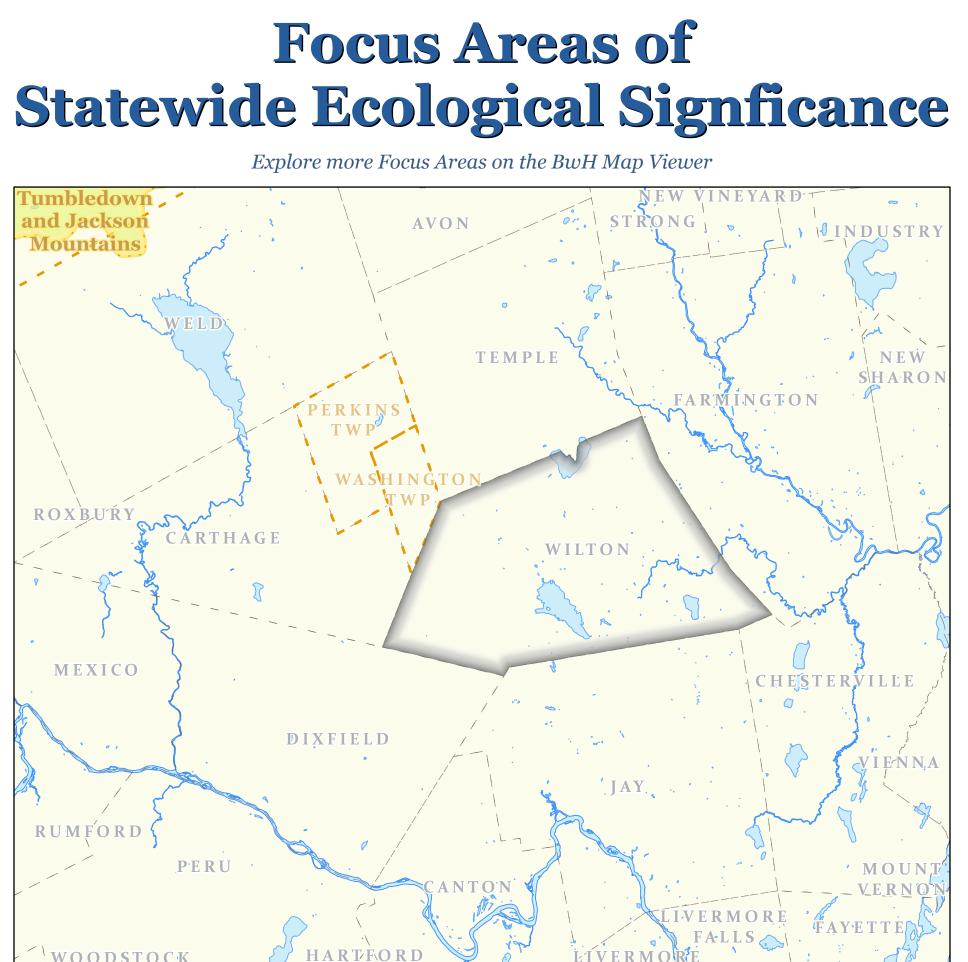
equips Maine communities, landowners, and conservation partners with tools to protect, restore, and connect important habitats and ecosystems in a changing climate.



This map is nonregulatory and is intended for planning purposes only







TOWNSHIP BOUNDARIES ME Office of GIS (2021) IMPERVIOUS CCAP NOAA impervious land cover (2022) HYDROLOGY US Geological Survey (2016)



## **Beginning with Habitat (BwH)**

www.beginningwithhabitat.org

## Wilton

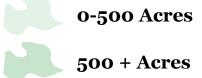


**Organized** Towns

Maine Stream Habitat Viewer Road Stream Crossings

## Habitat Blocks

Comprehensive Plan Review Criteria Rule (DACF Chapter 208) requires blocks >500 acres be considered important natural resources for town comprehensive planning.



500 + Acres



**Development Buffer** 



**Conserved Lands** Fee and Easement Conservation Land

CONSERVED LANDS ME Dept of Ag., Cons., and For., Land Use Planning Comm'n, UNDEVELOPED HABITAT BLOCKS Beginning with Habitat (2020)

FOCUS AREAS & HABITAT CONNECTORS Beginning with Habitat (2023) MAINE STREAM HABITAT VIEWER CROSSINGS ME Dep. of Inland Fisheries and Wildlife (2024) ME Dep. of Inland Fisheries and Wildlife (2022)



Map Prepared by Maine part by Looi

